SOCIAL IMPACT ASSESSMENT

ON

LAND ACQUISITION FOR CONSTRUCTION OF INTEGRATED FACILITATION CENTER – ENTRY AND EXIT POINT

IN ABHIRAMPARA, WEST GARO HILLS DISTRICT





Meghalaya Institute of Governance (MIG) Lumpyngad Cottage, Bishop Cotton Road, Shillong- 793001 Phone No.: 0364-2505977, Email:<u>migshillong@gmail.com</u>

l.no	Chapter	Page no 2	
1.	About Meghalaya Institute of Governance		
2.	Executive summary	3-4	
3.	List of Maps	5	
4.	List of Tables	5	
5.	List of Charts	6	
6.	List of Pictures	6	
7.	List of Annexures	6	
8.	Description of project	7-8	
	1.1 Objective of project1.2 Need for the project1.3 Project location1.4 Project scheduled for implementation1.5 Map for proposed project area		
9.	Research Methodology 1.1 Research method 2.2 Methods for data collection 2.3 Data processing and analysis	9-10	
10.	Demographic profile of the village	11	
11.	Description of project area	12-13	
12.	Anticipated project impact	14	
13.	Data analysis and interpretation	15-30	
14.	Public consultation and disclosure	31-33	
15.	Major Findings And Recommendations	34-37	
16.	Social Impact Mitigation Plan	38-40	
17.	Conclusion	41	
18.	Annexures	42-75	

ABOUT MEGHALAYA INSTITUTE OF GOVERNANCE

The Meghalaya Institute of Governance was created as one of the institutional support mechanism of the Meghalaya Basin Development Authority with a vision to explore, share and promote good governance in Meghalaya by assisting the government, private sector, the voluntary sector and the communities in putting good governance into practice.

In exercise of powers conferred by the Sub Section (1) of Section 4 of the Right to Fair Compensation and Transparency, Rehabilitation and Resettlement Act, 2013 (No. 30 of 2013), the Government of Meghalaya had notified the Meghalaya Institute of Governance as the State Social Impact Assessment Unit for carrying out Social Impact Assessment Study.

The Social Impact Assessment Team is as follows:

1)	Shri. A.B.S. Swer, OSD, MIG	(Team leader)
2)	Shri. Daniel Ingty, OSD, NRM	(Member MIG)
3)	Shri. PrabhakarBoro, MIG	(Programme Associate)
4)	Smt. Andrina M. Marak, MIG	(Programme Associate)
5)	Smt. Sillingchi G. Momin	(SIA Volunteer)
6)	Smt.Elicebond K. Sangma	(SIA Volunteer)
7)	Shri. RajuBoro	(SIA Volunteer)
8)	Smt. TeniTemsiMarak	(SIA Volunteer)

Publication year: 2016

EXECUTIVE SUMMARY

The Meghalaya Institute of Governance had carried out a Social Impact Assessment Study for the setting up of Integrated Facilitation Centre - Entry and Exit point at Abhirampara Village. The objective of this study is to identify the likely impacts which may result from the construction of the proposed project.

The concept of Integrated Facilitation Centre – Entry and Exit Point came up as a concession to the demands of local pressure groups to set up the Inner Line Permit to check on the entry of unwanted elements into the state. The Facilitation Centre – Entry and Exit Point was proposed to be set up in all sensitive areas of the state to address the issues of unauthorized immigration into the state, illegal flow of trades and goods, criminal activities, etc. The Facilitation Centre- Entry and Exit Point proposed by the government of Meghalaya aims to address these issues by preventing unlawful entries into the State and to facilitate the legal flow of people, goods and vehicles into the State.

The Integrated Facilitation Centre - Entry and Exit Point is proposed to be set up in Abhirampara village which falls under the Tikrikilla Block, West Garo Hills District. The proposed project site Abhirampara is located along the border of Assam and is about 117 km away from the district headquarter, Tura and about 50 km toGoalpara which is the nearest commercial town.

The amount of land to be acquired for this project measures 32426.89 Sq.mt. The village has a mixed community of Garo, Boro, Hajong and Koch residing around the area. The occupational status in the village is mainly agricultural with few people engaged in business. The literacy rate among the people is low. The socio economic survey of the respondents shows that majority of the respondents fallin the age groups of 18-49 years. They are mostly small traders and farmers with little or no educational qualifications with majority of them earning between Rs. 50,000 per annum to Rs.1,00,000 per annum

The research methods adopted for this study was quantitative wherein the primary data was collected from the respondents by using research tools like reconnaissance survey, interview scheduled, focus group discussion, questionnaire and public hearing etc. The secondary data was collected from the Office of Deputy Commissioner (Revenue Branch), Tura. Data analysis and interpretation shows that the majority of the people from Meghalaya carry out normal economic

activity with Assam in term of trading and marketing where no payment for utilising the market is involved. Traders from Assam do not create any nuisance.

In terms of setting up an Integrated Facilitation Centre – Entry and Exit Point at Abhirampara, the majority of the respondents feel that the Facilitation Centre- Entry and Exit Point will increase the market flow and improve the relationship between the people of two States. No effect on the community way of living and further improvement in the safety of the people in the village is expected.

A Public Hearing was conducted as part of the Social Impact Assessment study. More than 30 people were present for the hearing which was chaired by Shri. Kapil Koch, MCS, Block Development Officer, Tikrikilla, in the presence of Smt. P.T.D Sangma, MCS, EAC, Revenue and Yvette G. Momin, Tourist Officer. During the hearing the major findings of the study were shared and discussed with the people. Apart from the issues highlighted by the Social Impact Assessment team, land owners raised issues concerningtheir property characteristics.

From the findings and Public Hearing, we can conclude that the proposed project will have minimal effect on the community as a whole and the setting up of the Facilitation Centre within Abhirampara village will bring a sense of security and well-being to the people. This Facilitation Centre was seen by the people as an initiative to not only regulate the flow of goods and services but as an initiative to address immigration and land encroachment which is one of the main issues at present. The Integrated Facilitation Centre is also expected to develop the area by bringing employment and economic opportunities to the local people.

LIST OF MAPS			
Description of Map			
Map of Project site showing an area measuring about 32426.89sq. mtr approximately			
2 Map of Project site showing an area measuring about 32426.89 sq. mtr Approximately			

LIST OF TABLES				
Sl.no	Description of Tables			
1.	Table 1: Profile of directly affected Respondents			
2.	Table 2: Age of Respondents			
3.	Table 3: Gender of Respondents			
4.	Table 4: Highest level of education of Respondents			
5.	Table 5: Occupation of Respondents			
6.	Table 6: Annual Income of respondents			
7.	Table 7: Respondent's Travel to Assam			
8.	Table 8: Frequency of Travel to Assam			
9.	Table9: Primary purpose of visit to Assam			
10.	Table10: Mode of transportation to Assam			
11.	Table11: Route used by respondents			
12.	Table12: Problem faced when returning from Assam			
13.	Table13: Visit by Assamese People			
14.	Table14: Purpose of visit by Assamese people			
15.	Table 15: Payment of fees by outsider for trading in Tikrikilla village.			
16.	Table 16: In Flow and Out Flow of Goods			
17.	Table 17: Problems from the people coming from Assam			
18.	Table18: Concerns about people coming from outside of the state			
19.	Table 19: Awareness level on the setting up of a Facilitation centre			
20.	Table 20: Respondent views on the functioning of an Entry and Exit Point.			
21.	Table 21: Feeling about the construction of an Entry and Exit Point			
22.	Table22: Change in the market flow after the Construction			
23.	Table 23: Change in relationship between people on both side after construction			
24.	Table 24: Change in community way of living after the construction			
25.	Table 25: Change in safety of the people after Construction			

LIST OF CHARTS			
SI No. Description of Chart			
1.	Age of Respondents		
2	Occupation of Respondents		
3	Frequency of travel to Assam		
4	Purpose of visit by Assamese people		
5	Problems from Assamese people		
6	People's concern		
7	Awareness level on setting up of Facilitation Centre		

LIST OF PICTURES			
Sl. No.	Description of Picture		
1.	Proposed site for Integrated Facilitation Centre cum Entry and Exit Point		
2	Proposed site for Integrated Facilitation Centre cum Entry and Exit Point		
3	Photo from Public Hearing at Abhirampara		
4	Photo from Public Hearing at Abhirampara		
5	Photo from Public Hearing at Abhirampara		
6	Photo from Public Hearing at Abhirampara		

LIST OF ANNEXURES			
Sl. No	Description of Annexures		
1.	Notification of Meghalaya Institute of Governance as the Social Impact Assessment		
	Unit.		
2	Letter for conducting Social Impact Assessment Study at Abhirampara.		
3	Public notice to conduct Public Hearing at Abhirampara.		
4	Statement of land		
5	List of participants present at the Public Hearing		
6	Representation submitted by the Land Owners Committee of Abhirampara		
7	Land statement prepared by the Land Owners Committee of Abhirampara		
8	Semi-structured interview scheduled for Abhirampara Village Authority.		
9	Questionnaires for the indirectly affected Respondents.		
10	Questionnaires for the directly affected Respondents.		

Land Acquisition for Construction of Integrated Facilitation Centre - Entry and Exit Point at Abhirampara, West Garo Hills District.

1. Description of Project

1.1 Objectives of The Project

The objective of this project is to check the entry of people into the state and to facilitate legal flow of people, goods and vehicles into the State.

1.2 Need for The Project

In order to address the issues of unauthorised immigration, illegal flow of goods and service, criminal activities, etc. into the state of Meghalaya the Facilitation Centre will act as a check for the exchange and interaction of goods and services between the states of Assam and Meghalaya. The Integrated Facilitation Centre will facilitate all arrivals and departures of people from the state as well as carry out inspection to avoid any kind of unforeseen issues.

1.3 Project Location

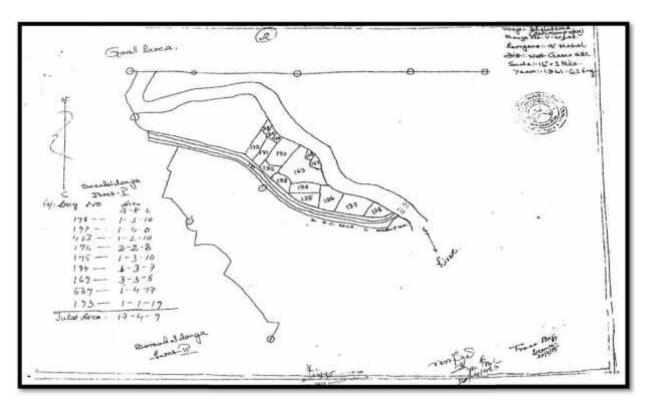
The Integrated Facilitation Centre- Entry and Exit Point will be constructed in Abhirampara under the Constituency of Tikrikilla Community and Rural Development Block, West Garo Hills District. The total land to be acquired for the proposed project on the side of AMPT road (Agia, Medhipara, Phulbari and Tura Road) measures about 32426.89 Sq.mt.

1.4 Proposed Schedule for Implementation

The project was proposed in January, 2015 but due to suitable project site selection, the project implementation has been delayed.

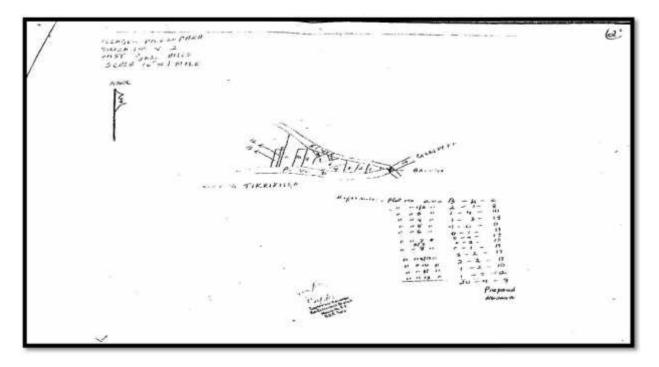
1.5 Maps for Proposed Project Area

The map provided in the report is conducted by the Office of the Deputy Commissioner (Revenue Branch)Turaand Garo Hills Autonomous District Council, West Garo Hills District.



Map 1: Proposed site of Abhirampara showing an area of 32426.89 Sq. metres (approx.)

Map 2: Proposed site of Abhirampara showing an area of 32426.89 Sq. metres (approx.)



Source: Office of the District Commissioner (Revenue Branch), Tura, West Garo Hills District.

2. Research Methodology

2.1 Research Method

The research strategy that the research team has used is a descriptive method. This method describes the specific behaviour or facts concerning the nature of the situation. It involves the gathering of data that describe the events, organise, tabulate, depicts and describe the data collection.

2.2 Methods for Data collection

Reconnaissance Survey: The reconnaissance field survey was first carried out to understand the project area before formulating the questionnaire and interview for the primary data collection. Before the data was collected, the research team surveyed the project area, briefed the functionaries and the respondents about the purpose of the data collection and type of data required.

Secondary Data: The research team first reviewed and carried out research on related literature to understand the requirement and needs of the project area. Based on these review of secondary data, the team was able to get an insight on the background of the project and this has allowed for group identification and formulation of questionnaire design. Secondary Data of relevant documents were obtained from the State Department Officials based on the project type like the details of project profile, type of investment, maps, details of land owners, etc.

Primary data: During the field research, the following methods were used to gather information: Interview (Semi-structured and Key Informant Interview), questionnaire, focus group discussion and field observation. The research team has taken a sample of the 10 directly affected respondents and the sample of 40 indirectly affected respondents from nearby villages, market places and the functionaries from the Village Executive Committee using different methods. The target group for respondents has been selected on the basis of people coming and going between the two states like traders, drivers, farmers, etc. The methods were used in the field both at the community level and household level. The methods used were structured and designed based on the likely impact on the project area.

Public Hearing: As part of the requirement of the Right to Fair Compensation and Transparency in Land Acquisition, Rehabilitation and Resettlement Act, 2013 (Section) after the submission of a draft report to governing bodies including the village authority, a public hearing is held at the

affected village. The public hearing is conducted with a notion to convey the major findings to the people and to receive further suggestions and opinions on the developmental work within their village. The public hearing was held at Orchid Dhaba in Abhirampara on 30th June 2016.

2.3 Data Processing and Analysis

The data collected has been systematically arranged, organised and tabulated by the Social Impact Assessment Team.

Demographic Profile of the Village

Abhirampara village falls under the administrative block of Tikrikilla Community and Rural Development Block in West Garo Hills district. The village is about 117 km from the district town, Tura and about 20 km to Lakhipur which is the nearest town in Assam and 50 km to Goalpara another economic commercial Town in Assam. The village has a mixed community of Garo, Boro, Hajong and Koch residing around the area. The occupational status in the village is mainly agricultural with few people engaged in business. The nearest market place is Tikrikilla bazar which is about 1 km away. The residents of the adjoining areas do most of their daily marketing from this particular market. The area concerned lies adjoining to the Assam border and the people of both sides have good social and economic relations.

4 DescriptionofProject Area:

The location of the land to be acquired for the construction of Integrated Facilitation Centre cum Entry and Exit Point is at Abhirampara which belongs to 9 individuals and one Association. The total land to be acquired for the project measures about approximately 32426.89 Sq.mt. From the observation, it was found that the land to be acquired is a paddy field situated on an upland. At present cultivation of vegetables was seen. There is also presence of one pucca structured house, one half completed puccastructured house and one kutcha structured house. The facilitation centre will be constructed very close to the Assam border, and besides the AMPT road (Agia, Medhipara, Phulbari, Tura Road) which is the main economic route connecting Meghalaya to Assam in this part of the region. Towards the North of the project site is the Ojagorriver and an army camp is based directly opposite to the proposed site.

The pictures below were taken during the reconnaissance survey or preliminary site visit carried out by the Social Impact Assessment Team from the Meghalaya Institute of Governance, Shillong.



Photo 1: Proposed site for Integrated Facilitation Centre cum Entry & Exit Point

Photo 2: Proposed site for Integrated Facilitation Centre cum Entry & Exit Point



Source: Meghalaya Institute of Governance, Social Impact Assessment Unit, Shillong

5. Anticipated Project Impacts

The project site is an upland where rice and vegetables are grown, and is owned by 10 land owners in total. There is presence of one pucca structured house, one half completed pucca structured house and one kutcha structured house which will be affected.

The half completed pucca house was built prior to the selection of the project site for settlement purpose by Dinesh Hajong, which he has now stopped working on. The other pucca structured house belongs to the Auto Association.

The effect on the household's movable and immovable assets is minimal. The livelihood of the land owner will be affected as they use the land for agricultural purposes, however mainly for self-subsistence.

The presence of Entry and Exit Point will keep a check on the illegal flow of goods, infiltration and illegal immigration.

According to the Social Impact Assessment study, issues such as illegal transportation of goods, free flow of goods, vehicles, rise in criminal activities, difficulties to access to basic amenitiesetc. are some of the problems which are likely to be faced by the villagers if there is no proper scrutiny along the border.

Tikrikilla Bazar is about a kilometre away from the proposed point, which serves as the main commercial centre for this area. The market therefore provides employment and economic opportunities to many who earn their living through trade and commerce. The market not only caters to the local residents of Meghalaya but also to the residents of Assam. During the study, it was also observed that close to the proposed site there are large areas of agricultural land and hence it can be noted that agriculture is another major occupation of the area.

The construction of an Integrated Facilitation Centre cum Entry and Exit Point at Abhirampara is likely to affect the traders and daily commuters of that particular area as well as nearby villages like Borodoldonga, Loskorpara, Tikrikilla market, Kadamsali, Kathalbari, etc., who travel to and fro between Assam and Meghalaya. The businessmen trading between the two states are likely to be affected, especially those who do not have valid documents for trading between the areas.

6. Data Analysis and Interpretation

The primary data collected and gathered from the respondents has been analysed and interpreted by the SIA Team.

6.0 Directly Affected Respondents

SI. No.	Name	Land ownership	Class of Land	Area of Land	Property Characteristic	Make
1.	Smt. RashmiKhaklari	Own	Foring		• Land	
2.	ShriRahenHajong	Own	Foring		• Land	
3.	ShriBenedickMarak	Own	Foring		LandHouse : 1 no.	Kutcha
4.	ShriKamaleswarHajong	Own	Foring		• Land	
5.	Smt. RashmiKhaklari	Own	Foring		• Land	
6.	ShriPrabinBasumatary	Own	Foring		• Land	
7.	Auto Association	Own	Foring		landHouse : 1 no.	Pucca
8.	ShriSomenBoro	Own	Foring		• Land	
9.	ShriKamaleswarHajong	Own	Foring		• Land	
10.	Shri Dinesh Hajong	Own	Foring		LandHouse : 1 no.	Pucca
11	Smt. Mickilla N. Sangma	Own	Foring		• Land	
12	Smt. SonaliHajong	Own	Foring		• Land	

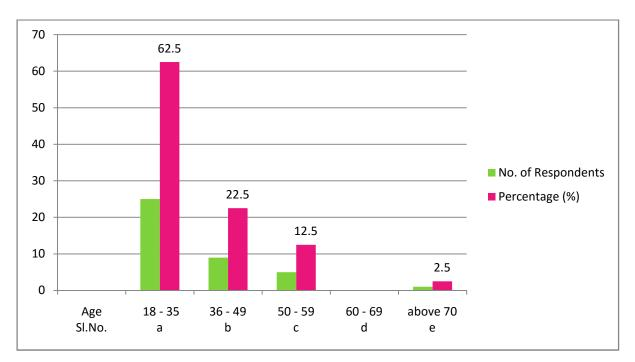
This section further describes the data collected from the directly affected respondents falling under the age group of 18-70 years. From the total respondents who will be affected directly, 5 are males, 4 are females and one plot belongs to the Auto Association. No member was present from the Auto Association for the interview and focus group discussion that was held. 11% of the respondents were found to be illiterate and the remaining 89% barely educated till high school. From the respondents it is found that the majority, i.e. 44% are engaged in agriculture while the rest are engaged in small business, as casual labourer, etc. The other sources of livelihood undertaken by the respondents are horticulture, fishery, dairy farming, piggery which however are mainly for self-consumption. From among the total respondents, only 3 fall under BPL category. 7 respondents said that they own alternate land while 2 responded that they do not have an alternate land of their own. The question of resettlement does not arise as the respondents do not dwell in the proposed site. The study also took the respondents view on whether there was need for the integrated facilitation centre cum Entry and Exit point, to which 100% responded positively and said that there is a need for the said project as it will check on immigration, illegal trading and also help develop the market and bring about competition and business prospects which in turn will increase employment of local people. When asked about their aspirations from the project, the land owners requested for adequate land compensation, employment for their children based on educational credentials and a business outlet in the said project hence considering the acquisition of their land.

6.1 Socio- Economic Profile of the Indirectly affected Respondents

This section describes the socio- economic profile of the Respondents falling under the age group of 18-70 years.

Table 2: Age of Respondents				
		No of Respondents	Percentage (%)	
Sl.no	Age of Respondents			
А	18-35	25	62.5	
В	36-49	9	22.5	
С	50-59	5	12.5	
D	60-69			
Е	Above 70	1	2.5	

Chart 1: Age of Respondents



The table 1 and Chart 1 indicate the respondent's age groups. Majority of respondents fall under the age groups of 18-35 years.

Table 3: Gender of Respondents			
		No of Respondents	Percentage (%)
Sl.no	Gender		
a	Male	40	100
b	Female	0	0

Table 3 indicates the gender of the respondents. It is seen that all of the respondents are male and there are no female respondents. Most of the occupations like economic activities, agriculture, daily wages, etc. were seen to be carried out by males.

Table	Table 4: Highest Level of Education of Respondents				
		No of Respondents	Percentage (%)		
Sl.no	Education				
a	Illiterate	1	2.5		
b	Primary (class V)	4	10		
с	Upper primary (Class VIII)	4	10		
d	Secondary	8	20		
e	High school	10	25		
f	Others	13	32.5		

Table 4 indicates the highest level of education of the respondents. From the table above it can be noted that majority are literate and are educated above higher secondary. There are however many who are educated between Class V to High School after which most stop pursuing their further education.

Table 5: Occupation of Respondents				
Sl.no	Occupation	Percentage (%)		
a	Farmers	0		
b	Government Employee	5		
с	Business	92.5		
d	Student	2.5		
e	Casual Labourer	0		
f	Daily wage worker	0		
g	Others	0		

Chart 2: Occupation of Respondents

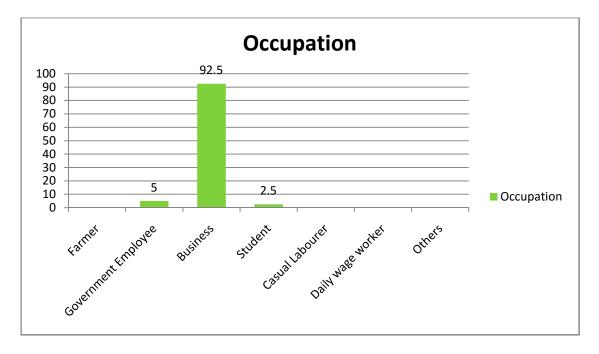


Table 5and Chart 2 indicate the major occupation of the respondents. The major occupational status of the respondents is small retail businesses and quite a number are engaged in other occupations.

Table 6below shows that in terms of income , 40 % of the respondents earn more than Rs.1,00,000 per annum and 57 % earn between Rs. 50,000 per annum to Rs.1,00,000 per annum and 3% of respondents earn less than Rs. 25,000 per annum.

Table	6: Annual Income of Respondents		
Sl.no.	Income per annum	No of Respondents	Percentage (%)
a	Less the Rs. 25,000	0	0
b	>Rs. 25,001- less than Rs. 50.000	1	2.5
с	>Rs. 50,001- less than Rs. 75,000	10	25
d	>Rs. 75,001- less than Rs. 1,00,000	13	32.5
e	>Rs. 1,00,001	16	40
f	Not earning	0	0

6.2 Utility and Accessibility of Inter-State Travel

The research team assessed the frequency of travel by the respondents. The research team also attempted to understand the issues and concerns of the respondents whiletravelling to Assam as well as grievances of people from outside the state entering Meghalaya.

Table	Table 7: Respondent's Travel to Assam				
Sl.no	If respondent travel to Assam	No of Respondents	Percentage (%)		
a	Yes	40	100		
b	No	0	0		
с	never	0	0		

Table 7 above indicates that all the respondents travel to Assam. The close proximity to the border hence makes it easier for the local people to go into adjoining areas of Assam. Also the main highway i.e., the AMPT road cuts across adjoining areas of Assam and connects major commercial towns like Goalpara and Guwahati.

Table 8: Frequency of Travel to Assam				
		No of	Percentage	
Sl.no	Frequency of Travel to Assam	Respondents	(%)	
а	Everyday	14	35	
b	Once in a week	5	12.5	
С	Twice or more in a month	21	52.5	
d	Never	0	0	
е	Once in a year	0	0	

Chart 3: Frequency of Travel to Assam

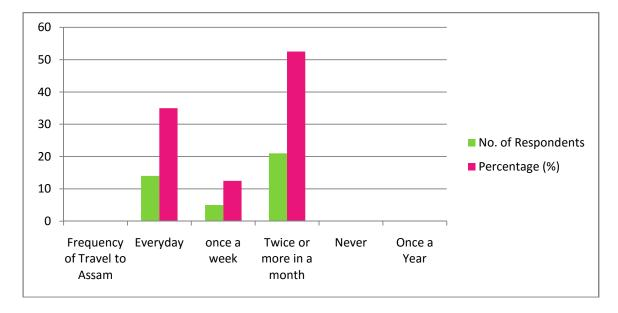


Table 8 and Chart 3indicate the frequency of travel made by the respondents. Many of the respondents travel on a daily or weekly basis to Assam. The majority however travel twice or more in a month. The close proximity to the border thus makes it easier for the local residents to travel on a daily basis.

Table	Table 9: Primary Purpose of Visit to Assam				
		No of Responses	Percentage (%)		
Sl.no	Primary purpose of Visit to Assam				
а	Marketing	36	40.4		
b	Casual labourer	3	3.3		
с	Medical accessibility	16	17.9		
d	Accessibility to Education	5	5		
e	Trading	22	24.7		
f	Daily wage	3	3.3		
g	Others	4	4.4		

Table 9 above shows the primary purpose of the respondents travel to Assam. It can be noted that majority travel mainly for marketing and trading purposes. Medical accessibility is another important reason for their travel to Assam as there are nogood hospitals in the area with proper facilities. Many therefore travel to Goalpara and Guwahati for the same. The local people also go to these towns to work as casual labourer and daily wagers. The findings also show that quite a number of local people have their lands in adjoining Assam areas and also have social relations across.

Table	Table 10: Mode of Transportation to Assam				
		No of Responses	Percentage (%)		
Sl.no	Mode of transportation				
a	Public transportation	34	85		
b	Private transportation	11	27.5		
c	By foot	2	5		

Table 10 above shows that majority of the respondents use public transportation like local sumo, buses, etc., There are many buses coming in from Assam that use the route frequently connecting Tikrikilla to towns in Assam such as Guwahati, Goalpara, Mankachar and Dhubri. There are many who use their private vehicles as well to travel to these places. The respondents also go to the adjoining Assam areas on foot as it is very close by and presence of many interior village routes in the area makes it easy.

Table 11: Route Used by Respondents				
		No of Responses	Percentage (%)	
Sl.no	Route used by Respondent			
a	Village/ interior roads	9	18.36	
b	Main State Highway	40	81.63	
с	Others	0	0	

Table 11 shows that majority of the respondents use the main state highway, i.e., the AMPT road (AgiaMedhiparaPhulbari and Tura road) which is the main route connecting this region to Assam and the district headquarter, Tura. There are many who use the village/ interior roads to travel to adjoining Assam areas for various purposes.

Table	Table 12: Problem Faced When Returning from Assam				
Sl.no	Problem faced when returning from Assam	No of Respondents	Percentage (%)		
a	Yes	0	0		
b	No	40	100		
с	Never	0	0		

Table 12 shows that majority of the respondents travelling to Assam to carry out various activities have never faced any problems. The only problem however stated by all is the condition of the road from Tikrikilla to Agia (AMPT road) which at present is at a dilapidated state.

Table13: People Coming from Assam						
	No of Respondents Percentage (%)					
Sl.no	Do people come from Assam?					
a	Yes	40	100			
b	No	0	0			
с	Never	0	0			

Table 13 shows that people from Assam visit Meghalaya. The close proximity to the Assam border and towns like Mankacharin Assam connected through this route makes it inevitable for Assam people not to go through this route or utilize the facilities available here such as centres offering health care, education and economic opportunities.

Table	Table No 14: Purpose of Visit by Assamese People				
		No of Responses	Percentage (%)		
Sl.no	Purpose of visit				
а	Trading of goods	36	39.13		
b	Driving	14	15.21		
с	Casual Labourer	26	28.26		
d	Daily wage	16	17.39		
e	Others	0	0		

Chart 4: Purpose of visit by Assam People

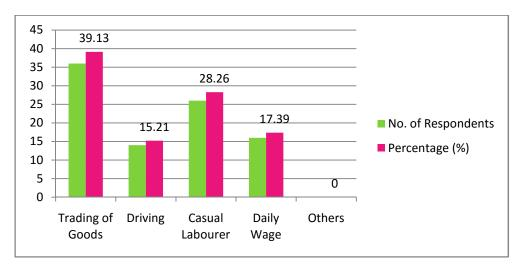


Table 14 and Chart 4showthe primary purpose of visit by the people from Assam to this area. It is observed from the above table that trading of goods is the primary purpose here. The presence of Tikrikilla market which is the main commercial centre in this part of the area makes this an obvious reason. The presence of market provides employment and economic opportunities

therefore and we can see that casual labourer, daily wagers and driving are the other major reasons for their visit to the area.

Table	Table 15: Payment of Fee by Outsider for Trading in Tikrikilla Village				
		No of Respondents	Percentage (%)		
Sl.no	Payment of fee for trading				
a	Yes	40	100		
b	No	0	0		
с	No Answer	0	0		

Table 15 shows that people from Assam trading in Tikrikilla and adjoining areas or other village markets within the state of Meghalaya have to pay a market day fee of Rs 10 toRs 20/ market day or Rs 1000 per annum based on the products in which they trade.

The fee iscollected by the Garo Hills Autonomous District Council and it is collected from every trader, even the traders from Meghalaya.

Table 17 : In Flow and Out Flow of Goods					
Sl. No.	In Flow	From	Out Flow From		
1.	Vegetables	• Assam	Beetle nut • Tikrikilla		
2.	Poultry		Vegetables		
3.	Fish		Timber		
4.	Groceries				
5.	Hardware materials				
6.					

Table 17 shows that the major produce of the area are beetle nut, vegetables and timber. The vegetables are sold in the weekly market in Tikrikilla and are also exported and sold in nearby areas like Lakhipur. Beetle nut and timber are also exported to places like Dhubri and Goalpara in Assam.

The in-flow of goods from Assam vary from vegetables, rice, dal, fish and other groceries to hardware materials such as metal rods, cement, etc. for construction. Many traders hence bring their goods for sale during the weekly market day on Friday.

Table	Table 18: Problems from AssamesePeople				
	Problem Faced with the Assam people No of Respondents Percentage (%)				
Sl.no					
a	Yes	4	10		
b	No	36	90		
с	Never	0	0		

Chart 5: Problems from Assamese People

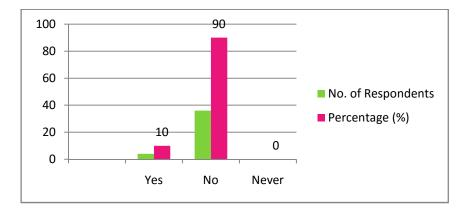


Table 17 and Chart 5 shows the problem faced with the entry of Assamese people into the state. Majority of the respondents said that they have never encountered any problem with the Assam people. However there are few who have said that they have faced problems with the people coming from Assam with theft being one of the major problems. There have been many instances of goods being stolen from shops and also cattle being stolen from nearby areas.

Table	Table 19: Concerns About People Coming from Outside of the State		
	Concerns about people coming from outside of the state	Percentage (%)	
Sl.no			
а	Theft	32.20	
b	Influx	27.11	
с	Inter- marriage	27.11	
d	Safety	0	
e	Social Mischief	6.77	
f	No idea	6.77	

Chart 6: Respondents' Concerns

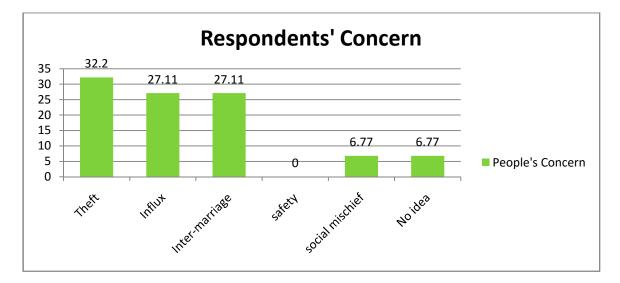


Table 18 and Chart 6show the concern of the respondents about people coming from outside the state. From the above, it can be noted that the primary concern of the people is theft as there have been many instances where cattle and goods were stolen from shops. The other major concerns cited by the respondents are influx and inter marriage. Influx has been a key issue in this part of the region with increase in people from outside states and land encroachment in the border areas.

6.3 Phase Wise Assessment of Proposed Construction Project

This section describes the respondent's awareness level on the proposed project.

Table 20: Awareness Level On the Setting Up of a Facilitation Centre			
		No of Respondents	Percentage (%)
Sl.no	Awareness level		
a	Yes	6	15
b	No	34	85

Chart 6: Awareness Level on the Setting up of a Facilitation Centre

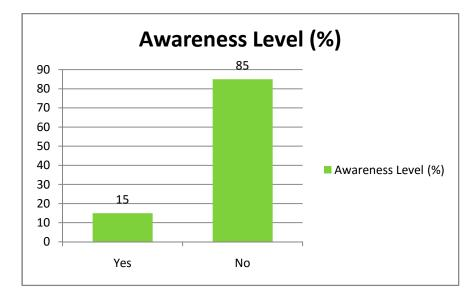


Table 19 and Chart 7 show that only 15% of the respondents were aware about the proposed project in Abhirampara while85% i.e. the majority of the respondents were unaware about the proposed project in the area.

	Table 21: Respondent Views On the Functioning of Entry and Exit Point			
	Respondent views on the functioning if an Entry and	No of	Percentage	
Sl.no	Exit Point	Responses	(%)	
a	Check on illegal immigration	41	36.28	
b	Check on illegal flow of trades and goods	34	30.08	
c	Check on criminal intention	38	33.62	
e	Others	0	0	

From Table 21 we can see that a majority of the respondents are of the view that the Integrated Facilitation Centre's key function should be to keep a check on illegal immigration which has

become major issue today with rise in population, changing demographics and encroachment along the border areas. The respondents also felt the need for check on illegal flow of trades and goods and check on criminal intent as well so as to curb social evils. This in turn will also help the police greatly to detect criminals and such activities.

Table	Table 22: Feeling Regarding the Construction of an Entry and Exit Point			
	Feeling about the construction of an Entry and	No of	Percentage	
Sl.no	Exit Point	Respondents	(%)	
а	Good	40	100 %	
b	Bad	0	0	
с	Okay	0	0	
d	No response	0	0	

Table 22 describes the feeling of the people on the setting up of a Facilitation Centre fromAbhiramparaand adjoining villages. All the respondents feel that the proposed project will be favourable for the residents of the Abhirampara and Tikrikilla as a whole. The proposed project therefore is expected to bring employment and economic opportunities for the local people and also bring systematiceconomic transactions.

Table 23: Change in The Market Flow After the Construction of E&E Pt.			
Sl.no	Change in the market flow	No of Respondents	Percentage (%)
а	It will make it better	40	100
b	It will make it worse	0	0
с	No change	0	0
d	No response	0	0

Table 23 shows the respondents view about their concerns on the market flow between the two states after the proposed construction is in place. To this majority stated that the Facilitation Centre will certainly make the market flow better as it will open up opportunities for many.

Table 24: Change in Relationship Between People On Both Side After Construction			
	Change in relationship between people on both	No of	Percentage
S1.	side	Respondents	(%)
No.			
а	It will make it better	33	82.5
b	It will make it worse	0	0
с	No change	7	17.5
d	No response	0	0

Table 24shows the respondents view on their concerns over the likely impact on the relationship of the people between the two states. It is observed from the data available that majority feel that the facilitation Centre will make the relation of the people on both sides better. However many feel it won't bring any changes and the relation between the people on both sides will be the same.

Table	Table25: Change in Community Way of Living After the Construction			
	Change in community way of living	No of Respondents	Percentage (%)	
Sl.no				
a	Yes	0	0	
b	No	34	85	
с	Remain the same	6	15	
d	Don't Know	0	0	

Table 25above shows the respondents concern over the likely impact on the village community life after the proposed construction. The majority are of the view that the Integrated Facilitation Centre will bring no major effect on the community way of living after the project completion while some state that the community will remain the same.

Table No 26: Change in Safety of the People After Construction			
Sl.no	Change in safety of the people	No of Respondents	Percentage (%)

a	It will make it better	13	32.5
b	It will make it worse	0	0
с	No change	13	32.5
d	Don't Know	0	0
e	No response	14	35

Table 26shows the respondents responsewhen asked about their concerns on the safety in the village after the construction of the proposed project. Many believe that the Facilitation Centre will strengthen and improve the safety of the people in the village and criminal activities like incidents oftheft, harassment etc. will be brought under control. There are many however who think that there will be no change in the safety of the people in the village and things will be the same as usual.

7. Data Collection from The Public Hearing Held at Abhirampara

The Meghalaya Institute of Governance had conducted a Public Hearing on the 30th of June, 2016 on the Integrated Facilitation Centre-Entry/ Exit point in Orchid Dhaba, Abhirampara



at 10:00 a.m. as part of the Social Impact Assessment study under the Right to Fair Compensation and Transparency in Land Acquisition, Rehabilitation and Resettlement Act, 2013.

ShriKapil Koch,

Photo 3: Photo from Public Hearing at Abhirampara

BlockDevelopmentOfficer(MCS)of

Tikrikilla, chaired the programme, where he stated that the Public Hearing was being conducted to inform the community and the general public at large in connection to the land acquisition for the purpose of Integrated Facilitation Centre cum Entry and Exit Point in Abhirampara measuring an area of 20 Bighas, 4 Kathas and 9 Lessas (27950.82 Sq. Mts.). He said that under TikrikillaBlock, two villages have been selected for putting up the Integrated Facilitation Centre i.e., Abhirampara and Medhipara. A year back for the first time GDC had come and measured all the lands. The village was also surveyed by the Revenue Branch DC office. Meghalaya Institute of Governance, Social Impact Assessment unit has also conducted the survey and interviewed the directly affected and indirectly affected households and hence the Public Hearing is being conducted now for further clarification on the said acquisition and review of the Impact assessment report. He read out all the land owners' names and said that here are 12 land owners in total and ended his speech by requesting the villagers/land owners to give any comments and feedbacks after the report was shared.

SmtPearla Tatyana D Sangma, (MCS)Extra Assistant Commissioner (EAC), Revenue, Tura, added, these lands were considered for putting the Facilitation Centre cum Entry and Exit Point. Entry and Exit Point will facilitate the issues of unauthorized immigration, criminal activities, illegal flow of people etc into the state of Meghalaya. At present people are coming to Meghalaya for many purposes like daily wage work, trading, etc. and they can easily trespass into our state and hence can do anything. The Facilitation centre thus will help to check whether they are entering for right or for the wrong reasons. It will benefit the daily life of the people here and also help the police to find out the culprits through this check point. This Facilitation centre will bring various benefits like parking, food plaza; rest room etc and many more departments will be working in a same roof. She also urged the public to give their comments and views as the public hearing was meant for them and any issue that arise will be taken care thereafter.

Voices of the village members:

1. Nokma Abhirampara - The Nokma of Abhirampara village had expressed his feelings of happiness on the proposed setting up of Facilitation Centre in the Village. He said that people from Assam are slowly trespassing into the village and occupying the lands. Some who are long-time residents of the village do not have valid Identity Cards. Many who are not residents of Meghalaya are slowly trying to occupy the area by various means and ways and hence the implementation of Inner Line Permit will help in controlling the inflow of people. With these words the Nokma of Abhirampara concluded his speech by thanking everyone who was present for the meeting.



2. MeckillaSangma added that according to the first initial visit to the site, respected officers had said that, employment will be provided to family members of those whose land is to be taken to which they were happy with the proposal. But as the officers now we're not sure for providing the same is creating problems to the people of the village to understand.

Photo 4: Photo from Public Hearing at Abhirampara

P.T.D Sangma (MCS, EAC Revenue) addressed Smt. MeckillaSangma'squery explaining that certain jobs cannot be given as compensation by the Government as the jobs demand necessary requirements and skills. However jobs like *chowkidar, mali,* etc. can be considered by the authority concerned. She also added that the rate for land compensation will be according to the Garo Hills District Council rates and that 5% rate may increase each year and it will be according to 2012 rate.

- 4. **NarodMochahary** (Member, Land Owners Committee)stated that the land is in the name of RashmiKhaklary and not in his name (NarodMochahary). He also stated that the names in the land statement prepared by the Garo Hills District Council needs to be corrected as there were many mistakes in the land ownership names and also the size of land holdings.
- 5. (Village member): According to one of the residents of the village, it is a request made by them to give a way for the villager to pass by through the project site.
- 6. **SmtiP.T.D Sangma** (**MCS**) replied to the villager saying the government will think over it and take a decision on the same.
- 7. A Representative from Auto Association also expressed his heartfelt happiness in setting up of the Facilitation Centre in the Village. He however revealed that they have not made land Patta (no certified land document) for that particular land.
- 8. ShriNarodMochaharythen highlighted the grievances and aspirations on behalf of the land owners committee, to the different authorities concerned on the purpose of land acquisition of Integrated Facilitation Centre cum Entry and Exit Point in Abhirampara.

Suggestions/ Feedback from the officials:-

- 1. ShriKapil Koch (BDO, MCS) said that the land documents should be proper and accurate according to the land document present.
- 2. The patta (certified land document) needs to be made by the land owners to receive the compensation from the government, which will be based on land measurements in the land record.
- 3. The Garo Hills Autonomous District Council should send their officials to check and verify the land holdings again in order to avoid unforeseen mistakes which were committed earlier.

Conclusion:

With lot of positive interaction, discussion, comments and feedbacks the villagers of Abhirampara are ready to accept construction of Facilitation Centre cum Entry and Exit point. The villagers showed their acceptance by raising their hands.

8. Major FindingsandRecommendation

8.1 Findings

In the social relations and community well-being, the following were observed:

- Majority of the respondents felt that after the proposed construction there will be no change in the relationship of the people between the two states.
- Majority of the respondent felt that the proposed project will have a better impact on the village in term of community way of living and safety.
- In their trade relations, the respondents have pointed out that at present, they have not faced any problems with the Assamese people who come to trade. Setting up of proposed Facilitation Centre Entry and Exit Point may disrupt these peaceful relations. The Facilitation Centre may bring hindrance to the freedom of entry and exit of Assamese traders into the state. However, change in this economic activity may lead to hike in pricesof goods and services that are brought by these traders to Tikrikilla and the other local markets in Meghalaya.



Photo 5: Public Hearing at Abhirampara

In the aspects of trade and economic activities the following was observed:

• The findings show that the majority of the respondents are owners of small retail shops and farmers. Since majority of the people living near Abhirampara are farmers and small business vendors, it is important to keep in mind that the proposed project does not affect and diminish the capacity to earn income to sustain their livelihood. As they are solely dependent on these above mentioned activities for livelihood.

• Majority of the respondents felt that the construction of the proposed Facilitation Centre Entry and Exit Point in the village will create a better market competition and bring business prospects to the area.

The following were observed with regards to criminal activities in the area:

- Majority of the respondents felt that the Facilitation Centre cum Entry and Exit Point should check towards influx, trades, illegal immigration, illegal flow of goods and services, illegal collection from unwanted quarters and criminal intentions etc. Hence, these will lead to honesty, security and reliability between residents, traders and officials thereby helping in economic growth.
- Through interview and conversations, it was found that the main social problem in that particular area is theft which was causing major hurdle for the people from time to time.

With regards to border issues the following were observed:

- Residents of Abhirampara village and adjoining areas who travel to Assam use the AMPT road (Agia, Medipara, Phulbari and Tura Road) and village interior road for trading, marketing, and other purposes like medical accessibility, visiting family members, etc. It is important hence that the proposed project have a system in place that does not hinder the mobility of the residents of Meghalaya, in terms of registration for arrival and departure, over payment of fees, especially for the ones from the concerned area.
- The findings and observation bring to light that majority of the people from adjoining Assam come to the village (proposed project site) and adjoining areas mainly for trading and to work as casual labourers and daily wage workers, thereby providing cheap labour, access to goods and services.
- Though cheap labour and goods are being received from traders from across the state, this however is taking a share on the job opportunities, economic opportunities, land resources and health services from the residents of Meghalaya, who can avail this opportunities instead.
- It is found through observation that due to its large accessible border area and unavailability of border fencings between Assam and Meghalaya, there are a number of interior village routes through which people from Assam could easily enter into

Meghalaya. The situation as such begs the question on how the Facilitation Centre would address the issue and keep a check on the same.

8.2 Recommendations

- During the public hearing it was found that the land statement provided by the Garo Hills Autonomous District Council (GHADC), had committed certain mistakes in regards to the number of land owners and their area of land holdings. This need to be examined in order to avoid future chaos. Hence, the GHADC is required to access to the proposed land and correct the same.
- In order to address to the need of the people early implementation of the proposed construction should be executed at the earliest. However, the local people should not face any kind of insecurity and hardship while using the Facilitation Centre-Entry and Exit Point.
- There need to be a system which wouldprovide identity cards or keep a proper register of locals to avoid over checking and difficulties in registration for arrival and departure of the local people especially those of daily visitors.
- Employment of local people should be a priorityfor unskilled or clerical jobs. It may be recommended that the use of locals to check the entry and exit of people would be best as the locals themselves can identify unwanted elements. It would to a certain degree create local employment opportunities.
- Collaboration between the Meghalaya and Assam Government is required to improve the accessibility to basic amenities in these border areas in term of road connectivity, education, health, livelihoods promotion, etc.
- Practice of accountability and transparency should be encouraged for functionaries who will be taking charge of the Entry and Exit Points cum Facilitation centre.
- Proper maintenance of the entry and exit point should be made to prevent any like of unforeseen problem.
- The directly affected respondents i.e., the land owners aspire for land compensation, employment to one of their family member's and a businessoutlet in the office complex. The aspirations may hence be considered taking into account the project impacts on acquisition of their land.

• The site is suitable for the said purpose and there is no such suitable alternative land nearby. The land hence can be acquired by the concerned authority fulfilling the conditions.

9. Social Impact Management Plan/ Social Impact Mitigation Plan for the Proposed Facilitation Centre-Entry and Exit Point at Abhirampara.

The Social Impact Assessment study team has committed efforts to ensure that the impacts of the proposed projectare maintained within the acceptable standards.

Socio-Economic Mitigation

• Work in collaboration with relevant government representative in the project area.



Photo 6: Public Hearing at Abhirampara

- Reinstall or rehabilitate social infrastructure removed or damaged due to the project development.
- Develop appropriate benefits for non-beneficiary community members residing in the project area. Benefits to be taken into consideration to include energy supply, installation of transformers, employment by giving the locals priority in terms of job allocations especially for activities requiring non-skilled laborers.
- Compensate land and property owners for acquired land and/or measurable disturbance:

The land owners' aspirations are:

1) Land compensation;

2) One of their family members be given a job in the proposed office to be set up as per educational credentials.

3) A Business outlet. The authority hence can look into the request considering the impacts of the acquisition of the land on the land owners.

- Introduce developed Resettlement Action Plan (RAP) and communicate project plans in acceptable time frame to all stakeholders.
- Conduct workshops at community level to facilitate impact monitoring on the environment, socio-economic and socio-cultural aspects.
- Enhance security in project area through community policing in collaboration with local community members.
- Develop Information Education and Communication (IEC) programmes on the projects social impacts and train community members to conduct awareness and training programmes.
- Develop programmes to enhance cohesion between project employees and the local communities for example development of sports activities.
- The study found that the people of Abhirampara and adjoining villages of Meghalaya are dependent on agricultural and other commodities coming from Assam. Hence there is a possibility that once the facilitation centre is installed the goods coming from Assam will lead to hike in price. In order to address to this fear, the functionaries responsible at the facilitation centre should give more concessions or free of cost to vehicles carrying these essential commodities to ensure the stability in the price.
- To further improve the progress of work and to avoid any disturbance during the construction phase, the local community and local authority can also be included in the developmental process. This can be done by providing prior information to the local authority before work progress as well as providing employment opportunity to the local people.

Environment, Health and Safety Mitigation

- Employ trained and qualified machine handlers and drivers.
- Ensure work concerning construction is conducted by trained workerswith strict adherence to safety standards.
- Avoid developing in areas of weak soil structure to avoid land slide

- Control soil erosion through timely clearing of excavations from project area; develop erosion control structure and excavate new areas only after finishingwork at opened segments among other measures.
- Develop afforestation programmes in collaboration with the community members.

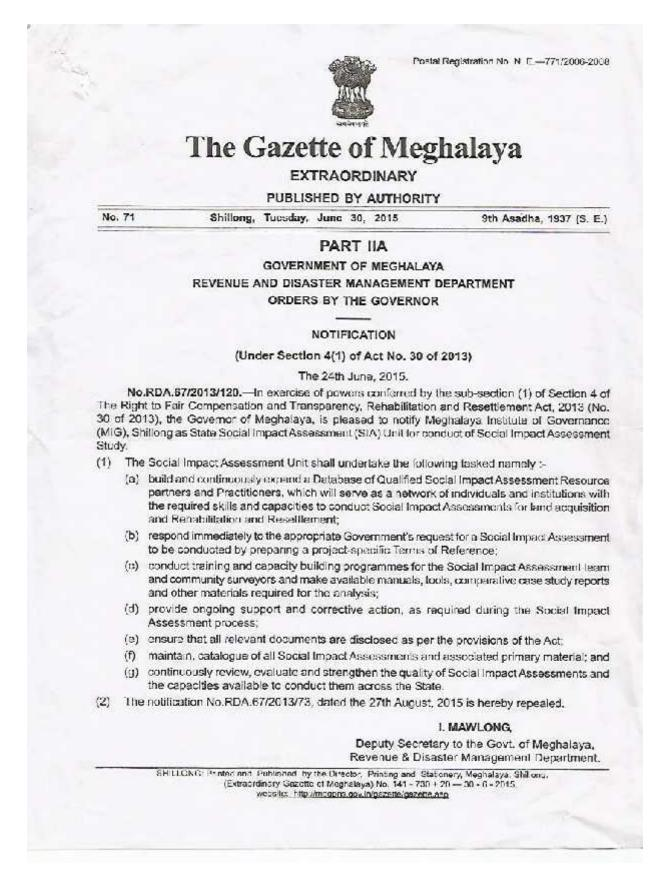
10. Conclusion:

The Government of Meghalaya's proposal to set up an Integrated Facilitation Centre – Entry and Exit Point at border villages has the potential to provide amenities erstwhile unavailable to the border villages. If the Integrated Facilitation Centre – Entry and Exit Point functions as planned, the border villages may benefit immensely from the project.

Based on observation and survey carried out with the respondents from Abhirampara and adjoining villages, the proposed project has a marginal effect on the community as a whole. It is seen as an initiative to improve the trade between the two states and increase the economy by opening up economic opportunities for the people of the adjoining areas. With certain functionaries in place, it would also address the issues of illegal immigration and land encroachment problems in Meghalaya. The infiltration and immigration problem is one major issue that causes great threat to the socio economic cultural and political aspect of the society today. Increase in population and shortage of resources, opportunities, change in demographic profile and socio political system as major issues arising out of it. The facilitation centre is therefore expected to be vital in addressing such issues.

The project is also expected to bring development to the area by creating an environment of market complex which will be beneficial economically to the people of the area.

Annexure 1: Notification of Meghalaya Institute of Governance as the State Social Impact Assessment Unit



Annexure2: Letter for conducting Social Impact Assessment atAbhirampara, for setting up of Integrated Facilitation Centre cum Entry and Exit Point at Abhirampara.

25 GOVERNMENT OF MEGHALAYA REVENUE & DISASTER MANAGEMENT DEPARTMENT Dated Shillong, the 8th July, 2016. No.RDA.104/2015/24 Shri B Hajong, MCS. From: Joint Secretary to the Govt, of Meghalaya, Revenue & Disaster Management Department. To. The Officer on Special Duty to the Govt. of Meghalaya, Meghalaya Institute of Governance, Lumpyngad Cottage, Bishop Cotton Road, Shillong Intregrated Facilitation Centres for Entry & Exit Point at Abhirampara in Subject: West Garo Hills District, Tura. Sir. With reference to the subject cited above, I am directed to request you to kindly submit the Draft Social Impact Assessment Report & Social Impact Management Plan in a single document for the project construction of Facilitation Centre at Abhirampara in West Garo Hills District, Tura at the earliest. It is to be impressed upon here that Under Section 4(2) of RFCT-LARR Act. 2013. The Social Impact Assessment Study has to be completed within a period of 6(six) months as per the date of its commencement. ours faithfully. Avoint Secretary to the Gavt. of Meghalaya, Revenue & Disaster Management Department.

Memo.No.RDA.104/2015/24-A

Dated Shillong, the 8th July, 2016.

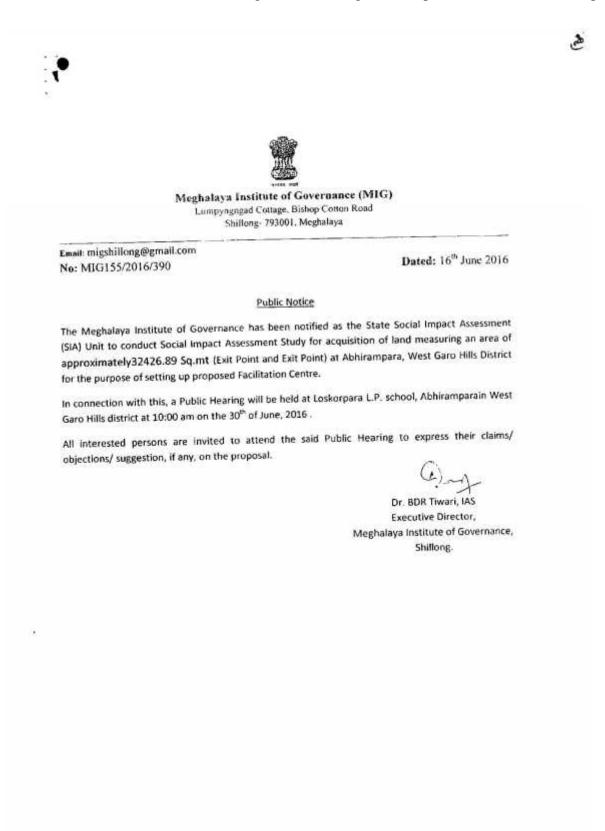
Copy to the Executive Director, Meghalaya Institute of Governance Shillong for information and necessary action.

By Order etc.,

Joint Secretary to the Govt. of Meghalaya, Revenue & Disaster Management Department.

c/dam

Annexure 3: Public notice for conducting Public Hearing atLoskorpara L.P School, Abhirampara.



Annexure 4: Statement of Land	that requires to be corrected.
-------------------------------	--------------------------------

9 <u></u>									
S. Com	1	r						Ċ	593
state									1
				104 W540	EXTURE				1923 - 101
		ement of affected iramparam West			for sitti:	ng up o	f Facilita	tion Cen	tre at
	SI. No	Name of Land Owner	Location	Plot No	Class of Land	Area of Land	Name of trees	Type of house	Sq fit
	1.	Smt.Roshme Khakallari	Abhiram	1,2	Foring	2-1-8	Nill	NB	Nitt
	2.	Shri.Rahan Hajong	do	3	do	1-4-10	do	do	-do-
	3.	Shri.Benidick Marak	do	4	do	1-3-18	do	Katcha house	216 sq fil
	4.	Shri.Kamata Snowar	do	5	do	4-0-0	do	Nill	Nill
	5.	Shri.Nərod Mochahary	do	6	do	0-1-15	do	do	do-
	6.	Shri.Probin Bashamotary	do	7	-do	0-4-13	do	-do-	351 sq fi
	7.	Auto Association	do	A 7	-do	0-2-10	do	Assam type house	do
*	8.	Shri.Somen Boro	-do	8	do	0-1-19	do	do	do
	9.	Shri. Komoleswar Hajong	do	10	-do-	2-2-17	-do-	Na	-do-
*	10.	Shri Denesh Hajo	-do-	9.12	-do-	3-2-17	-do-	Assam type house	-do-
	11.	Smt. Mikilla N. Sangma	-do-	11	-do-	1-2-10	-do-	NI	-do
	12	Smt Sonali Hajong	-do-	13	-do-	1-0-12	-do-	-do-	-do

Total Area 20-4-9.

1

Sr. Assistant Settlement Officer i/c. Re-Settlement Branch Garo Hills Autonomous District Council, Tura.

. W

ŝ

3:

Annexure 5: List of Participant's Present at The Public Hearing Held in Abhirampara on 30th Of June, 2016.

A	ttendance Sheet for the members pr Integrated Facilitation Centre cum		eld on 30 ^m June 2016	
SL. No.	Name	Designation	Contact No.	Signature
4	Gut. PTS. Sargura	EAC(Rev) Twe	8575526538	Qu
2.	YVETTE P.C.G. HOMIN	TOURIST OFFICER, WAST GARO HULLS	9083621171	ister?
3.	Shri K. Kach, Incs	Fightilla	8974101976	At .
4.	A.a. Bon,	Icknicelle Dur. Aloca	8794153316	Q-
5.	Shi Bollin Sque.	fx. Incice	940231/674	Pal-
6	Mickilla Lange	Houre wife	de-	Margn
7.	Shor Nowel Ch. Scrigna	Ex-Anny	9615216130	di
8	Mohitosh koch	Ofteam Sevali	9402504582	\$\$\$
2	Rashmi Khakhalang	·dard Anner		Shap-
10	Molai Rauna	Villager	9854785024	Maun
n	Jayanto Borco	Villager	7085393209	JayBare +
12	Samen Boto	Nillager		Blocy:
12	'छ ८१ ने ११ छर;	Villager		BCR - RT.
14	अन्म हाराः	Villager		对,更分
К	Konash Hujong	Villager		K. Hojon
16	Polena-Mara	Villager		p- Meri
17	Stainly typegth .	Program Assound	-	ton
18	Kaju koro.	SIA, DNIT, MEDA	899944888885	Bar.
19	Electrona Sangmia	SIA UNIT	8014618988	Ligma
20	Prakein sociemetry	Land Owner	9436368227	shy

21	Sillingchi G. Momin	SIA Whit	9862648710	Bari
22	Wonrappen Sycardial	MIG (Program		Queen
23	Amen ch. Hassene		_	Det
24	Joti Sh & Hajong			Stres =
25	Nilland Charle			Inchante
24	ArobindoHojang		940238696	6 Ats
27			en seure constant ser d'une	ank
28	Jotan Hajony.			SHH
29	Sharps jeet Hajong			all the second
30.	Sanja Bars		8473008502	April
\$1.	KASHA KAR BORD		9615186691	Public Ser
32	Dimesh Hayong			P.H.
23	Mathies D-Sans	nr.		p
34		Norma		Ne
	0			
		-		

Annexure 6: Representation submitted by the Land Owners Committee of Abhirampara

To, The Executive Director, Meghalaya Institute of Governance, Shillong Through Proper Channel. Dated Abhirampara, the 30th June, 2016 Sub:-Land acaquisition for setting up Entry-Exit Point at Abhirampara - Submission of representation claiming adequate conpensation etc. Sir. With reference to the subject cited abve, we the following land owners have the

honour to submit this representation relating to the government move to acquire our plots of land for setting up the proposed "Entry-Exit Point" at Abhirampara under the Tikrikilla Community and Rural Development Block, West Garo Hills District, Meghalaya to check the influx and illegal migration. The total area of the land proposed to be acquired for the purpose is approximately 18 bighas (32426.89 mt) within which our respective plots of land fall. The area of the land had already been surveyed and measured in spot several times by the officials of the Garo Hills Autonomous District Council, Revenue Branch and at the latest by the officials of the Deputy Commissioner, Revenue Branch, West Garo Hills, Tura, who who might have already submitted their report to the Government for executon.

That Sir, we welcome the Government move for setting up the said 'Entry-Exit Point' as a part of the comprehension mechanism to curb influx and illegal migration into our tinny State Meghalaya. However, we the land owners, in view of the imminent and direct affect, would like to place our grievances before you by submitting this representation claiming adequade compensation, for the proposed acquisition of our plots of land under the following terms and conditions, without the fulfillment of which we are not ready and agreeable to part with or transfer our respective plots of land to the Government:-

1. The area of our plots of land proposed tobe acquired is very much convenient and fit for settlement and business establishments as it falls under the growing Tikrikilla bazzar area along the northern side of the main NEC road, some of the land owners have already constructed dwelling houses and many are contempleting to settle their households by construing dwelling houses there, as the locations of their existings dwelling areas are turning very congested due to the increasing number of population and the separation of some of their joint families. Now, if their plots of land in question are acquired by the Government, it would not be easily affordable to purchase alternative plot of land for settlement in convenient areas, yet at the present souring prices of homestead land. Thus we want adequate compensation for our respective plots of lands before parting with or transferring the same to the Government.

Contd...

2. There are deserving unemployed children / wards in some of our families, therefore they shall have to be provided with Government job, at least one from each family, according to their quaification and fitness, if any vacancy of posts of various categories occur in various departments in connection with the setting up of the said Entry-Exit Point.

3. Other facilities to be available, such as business outlets rtc. in the project complex, preference should be given to the persons from the affected famlies in selection and allotment of the same.

4. There are some mistakes of names of some of the affected land ownes in the enclosed Annexure - should be corrected properly.

Under the aforesaid circumstances, we would like to urge upon to kindly take necessary steps for fulfilment of our terms and conditions on our claims before the parting with or transfiring our respective plots of land to the Government.

Your kind consideration and necessary action is highly solicited

Copy forwarded for favour of their kind information and necessary action to :-

- The Deputy commissioner, Ł West Garo Hills, Tura.
- 2 The Superintendent of Police. West Garo Hills, Tura-
- The CEM, GADC, Tura-3.
- 4 The Under Secretary, Govt. of Meghalaya, Revenue and Disaster Management Deptt, Shillong
- 5
- 6. Tourism Deptt, Shillong
- 7 The Block Development Officer, Tikrikilla, West Garo Hills-
- 8. The Gaonbura / Nokma, Abhirampara Village, West Garo Hills,

Yours faithfully,

1 Smt. Rashmi Khakhalary:- Rashmi Khakhalary 2 Shri Rahen Hajong - 3 (2 2 2) A. 3. Shri Benedick Marak Maturas Sugar 4 Shri Komoleswar Hajong Acond SUAL Hoge The Under Secretary, Govt of Meghalaya, 5. Secretary, Auto Association - S. Pourul Forest and Environment Deptt, Shillong The Under Secretary Govt. of Meghalaya, 6. Shri Somen Boro - Somen Baro 7 Shri Dinesh Hajong - Dime Sh Hay 8. Smt. Mithila N. Sangma Michilla n Sagna 9. Smt. Sonali Hajong Sonali Hajong 10. Shri Pratin Basumatay 15 abin Bosumating tory Land Owners, Abhirampara area P.O. &P.S. Tikrikilla West Garo Hills, Meghalaya

Annexure 7: Land Statement prepared by the Land Owners Committee

SC N.	Actual p arthing up End onrected proper Name of land Owner	Location	Plat No.	Classo of Jossid	have go	Norme of- tries	Type of Hense	Sq. 44.	Rimbules
s.	Sout. Rashmi Tchachadary	Mahuran. Para	1,2	Faring	51- 8	NÊU	Nú	พ่น	Suitable be
2	Shri Bahan Hojong	- do-	3	- 01 0 -	1-4-10	-do-	- do -	- sto-	and Austrian
3.	" Benedica Maran	- d	4	~ de -	1-3-1g	-d	Katong	216 Sq H.	
4.	" Konnalerioar Hajong	- di-	5	- ola -	4-0-0	- do -	n in	Nius	-de-
5.	Sond - Rashimi nchartenniany	- di -	6	-do-	0-1-15	- da -	-dp-	-dr -	-d
4.	Shri Prabin Baramatary	- 016 -	7	- do-	0-4-15	-4,-	-do -	-do -	-do-
7	Aste Association	- 010 -	A		0 -2 1D	-do -	Acsam	351	-di-
8	Shi Somen Bord	- do -	8	-do-	0-1-19	- 40-	Hún	Nin	- di -
9.	" Kamaleswar Hapone	- aks -	10	- d+ -	2-2-17	_ olo -	~ et v	-do-	-010-
10	10 73 5	- do-	9.12	-dy-	3-2-17	-du-	Asconn Tyre	4	And A la home
11-	Sout. Mithigh N. Samping	- d*-	11	- eto -	1-2-10	~do ~	Null	พน	Suitlement
12	" Sonni Hajong	-di -	13	do-	1-0-12	- de -	-do-	-do _	new all'

- Prepared by his land Owners.

Annexure 8:Semi-Structure Interview scheduled for Abhirampara Village Authority

MEGHALAYA INSTITUTE OF GOVERNANCE

Interview schedule for the members of Village Authority/Village Council Date:

Place:

TOPIC FOR SOCIAL IMPACT ASSESSMENT:

Land acquisition of land for Entry and Exit Point and facilitation centre at Abhirampara. **Impact Assessment**

- 1) How many people are involved in the land acquisition project?
- 2) What types of land has been acquired for the project?
- 3) What are the types of activities carried outside the surrounding proposed construction projects area?
- 4) What are the people's opinions on this proposed construction project?
- 5) What according to you are the problems that have cause the delay of the proposed construction project?
- 6) What are the problems faced by the community due to lack of an entry and exit point with the area?
- 7) How will this proposed construction project benefit the community as a whole?
- 8) What according to you are the problems likely to come up from this proposed construction project during the phase of its construction and after?
- 9) What according to you are the possible ways to address to problems likely to arise during the course of the project and after the project?
- 10) What are the problems you faced with the Assam police Outpost?
- 11) What according to you are the social fears that may prevent the proposed project from carrying forward?
- 12) Would you like to share any other opinion or suggestion on the proposed construction project?

Thank you for your time.

Annexure 9: Questionnaire for Indirectly Affected Respondents

MEGHALAYA INSTITUTE OF GOVERNANCE

Questionnaire for Respondents who are likely to be affected from the proposed Integrated facilitation Centre cum Entry and Exit point at Abhirampara, West Garo Hills, Meghalaya

	Part A: PROFI	LE OF THE RESPONDENT (Indirectly affected)				
1	Name					
2	Village					
	Age					
	a	18-35				
3	b	36-49				
3	с	50-59				
	d	60-69				
	e	Over 70				
	Gender					
4	a	Male				
	b	Female				
	What is your highest level of education?					
	a	Illiterate				
	b	Primary (Class V)				
5	с	Upper Primary (Class VIII)				
	d	Secondary				
	e	High School				
	f	Others				

	Occupation				
	a	Farmer			
	b	Government Employee			
	С	Business			
6	D	Student			
	Е	Casual Labourer			
	F	Daily wage worker			
	G	Others			
	Which community do yo	ou belong to?			
	Α	Scheduled Tribe			
7	В	Scheduled Caste			
	С	General			
	D	Others			
	Religion				
	Α	Hindu			
8	В	Muslim			
	С	Christian			
	D	Indigenous			
	Do you have a ration ca	rd?			
9	Α	Yes			
	В	No			
	Your ration card is cate	gorised as			
10	Α	APL (Pink)			
10	В	Antodaya(L.Green)			
	С	Annapoorna(Yellow)			

	D	BPL (D.green)				
		/				
	Part 1	B: IMPACT ASSESSMENT (Indirectly Affected)				
	Are you aware about the construction of Entry and Exit point in your Village?					
1	a	Yes				
	b	No				
	Do you travel into A	Assam?				
2	a	Yes				
2	b	No				
	с	Never				
	How often do you go or cross towards the Assam border?					
	a	Everyday				
3	b	Once in a week				
	с	Twice or more in a month				
	d	Never				
	What is the primary purpose of your visit to Assam?					
	a	Marketing				
	b	CasualLabourer				
Λ	с	Medical accessibility				
4	d	Accessibility for education				
	d	Trading				
	e	Daily Wage				
	f	Others				
5	If yes, what are the	problems faced by you?				

	a.	Unavailability of transport				
	b.	Payment made to people in authority				
	с.					
	d.					
	е.					
	What is the mode of tran	nsport used?				
6	a.	Public transportation				
U	b.	Private transportation				
	с.	By foot				
	Which route do you use?					
7	a.	Village/interior roads				
/	b.	Main state highway				
	с.	Other				
	Do you face any problems while returning back from Assam?					
8	Α	Yes				
0	В	No				
	С	Never				
	If yes, what are the prob	lems faced by you?				
	a.	Unavailability of transport				
9	b.	Payment made to people in authority				
,	с.					
	d.					
	е.					
10	Do people from Assam c	ome to your village?				
10	Α	Yes				

	В	No				
	С	Never				
	For what purposes have the Assam people come into the village?					
	Α	Trading of Goods				
11	В	Driving				
11	С	CasualLabourer				
	D	Daily wagers				
	Е	Others				
	Have you faced any kind	d of problem with the Assam People?				
12	a	Yes				
12	b	No				
		Remarks				
	What are your concerns when people from outside come into the village?					
	a.	influx				
	b.	Social Mischief				
13	с.	Inter-marriage				
	d.	Safety				
	e	Theft				
	f					
	g					
	Do you have to pay a fee	e for trading in Market?				
14	а	Yes				
14	b	No				
	c	Never				

	If yes, how much and ho	ow many times (do you pay?						
15	а.	Once a month							
13	b.	Every market	day						
	с.	Annually	Annually						
16	Who collect this trading fee from you ?								
	Do other people from ot	her states have	to pay a fee	for trading i	n ?				
17	a	Yes							
	b No								
	c								
18	How much do they pay	for trading in							
19	To whom do they pay the trading fee?								
20	What is the main produ ?	ce of this area							
	Is the produce exported	out ?		Yes :	No :	Where:			
	In Flow of go	ods	From	Out flow	of Goods	From			
	1)	8)		1)					
	2)	9)		2)		-			
21	3)	10)		3)					
	4)	11)		4)					
	5)	12)		5)					
	6)	13)		6)					

	7)	14) 7)					
	What are the different	ources of livelihood undertaken for your income ?					
	Α	Horticulture					
22	В	Piggery					
	С	Fishery					
	D	Dairy Farming					
	Ε	Others					
	Income per annum						
	Α	Less than Rs. 25,000					
	В	>Rs. 25,001- less than Rs. 50,000					
23	С	>Rs. 50,001- less than Rs. 75,000					
	d	>Rs. 75,001- less than Rs. 1,00,000					
	e	>Rs. 1,00,000					
	What do you feel about	the construction of an Entry and Exit point?					
24	a	Good					
24	b	Bad					
	c	Okay					
25	How will the the marke	flow on setting up of E&E point ?					
23	a	It will make it better					
	b	It will make it worse					

	c	No change			
	How will it affect the	relations between the people on both sides of the EnE			
26	a.	It will make it better			
-0	b	It will make it worse			
	с	No change			
	d				
	e				
	What according to yo	u are the reasons for such feeling?			
	а				
27	b				
21	c				
	d				
	e				
	What according to you are the ways in which an entry and exit point should function?				
	Α	Check on illegal immigration			
	В	Check on illegal flow of trades and goods			
28	С	Check on criminal intent			
	D				
		Others			
29	Will the construction	of an E&E Point affect community life of the people in the village?			

	a.	Yes			
	b.	No			
	С	No Change			
	Will the construction	on of an E&E Point affect the safety of the people in the villa	ge?		
30	Α	It will make it better			
	b.	It will make it worse			
	с.	No change			
	What according to you are the problems that may come up during the construction work?				
	Α	Non utilization of land			
	В	Environment problem			
21	С	Resistance from people			
31	D	Incompletion of work			
	e	Others			
	What according to you is the problem that may arise after the construction of E&E point?				
22	a	Traffic congestion			
32	b	Noise pollution			
	c	Difficulty in registration for arrival and departure			

	d	Over payment of fee			
	f	Poor maintenance			
	g	Loss of good rapport on both s	ide		
	h				
		Others			
	What according to you are the ways to address the problems?				
33	a.				
	b				
	What are your aspiratio	ns from the said project?			
34	a				
	b				
	e				

Thank you for your time

Annexure10 : Questionnaire for Directly Affected Respondents

MEGHALAYA INSTITUTE OF GOVERNANCE

Questionnaire for Respondents who are likely to be affected from the proposed Integrated facilitation Centre cum Entry and Exit point at Abhirampara, West Garo Hills, Meghalaya

Part A: PROFILE OF THE RESPONDENT (Directly Affected)

1	Name			
2	Village			
	Age			
	a	18-35		
2	b	36-49		
3	c	50-59		
	d	60-69		
	e	Over 70		
	Gender			
4	a	Male		
	b	Female		
	What is your highest level of education?			
	a	Illiterate		
	b	Primary (Class V)		
5	c	Upper Primary (Class VIII)		
	d	Secondary		
	e	High School		
	f	Others		
	Occupation	·		
6	a	Farmer		
	b	Government Employee		

	c	Business			
	d	Student			
	e	Casual Labourer			
	f	Daily wage worker			
	g	Others			
	What are the different sources of live	elihood undertaken for your income ?			
	a	Horticulture			
7	b	Piggery			
	с	Fishery			
	d	Dairy Farming			
	e				
	Income per annum				
	a	Less than Rs. 25,000			
8	b	>Rs. 25,001- less than Rs. 50,000			
0	c	>Rs. 50,001- less than Rs. 75,000			
	d	>Rs. 75,001- less than Rs. 1,00,000			
	e	>Rs. 1,00,000			
	Which community do you belong to?				
	a	Scheduled Tribe			
9	b	Scheduled Caste			
	c	General			
	d	Others			
	Religion				
10	a	Hindu			
	b	Muslim			

	c	Christian					
	d	Indigenous					
	Household Details						
	a	Total family size					
	b	Male					
11	c	Female	Female				
11	d	Children (below 18 yrs)					
	e	Elderly (above 64 yrs)					
	f	Differently abled	Differently abled				
	g	Any other household inc	Any other household income				
	Do you have a ration car	·d?					
12	а	Yes					
	b	No					
	Your ration card is categorised as						
	а	APL (Pink)					
13	b	Antodaya(L.Green)	Antodaya(L.Green)				
	c	Annapoorna(Yellow)	Annapoorna(Yellow)				
	d	BPL (D.green)					
	What kind of house do y	ou own?					
14	a	Kutcha					
14	b	Semi-kutcha					
	c	Pucca					
15	Does your house / Shop f	fall under the proposed site area	Yes	No			
13	Remarks						
16	Do you have a land of yo	our own?					

í					
	а	Yes			
	b	No			
	Part B : Impact Asse	ssment in the Proposed La	nd (Directly	y Affected)
	Type of Land				
	a	Barren Land			
	b	Agricultural land	Subsista nce	Comme rcial	Both
17	c	Settlement area			<u> </u>
	d	Forest			
	e	others			
	Property Characteristic				
		Pu	Semi Icca Pucca	Katc	ha
	House				
	School				
18	Shop				
	Place of Worship				
	Wall				
					i
	Trees				
	Others Specify				
10	Relation to Property				
19	a	own			
	b	Rented			

	Land Ownership Traditiona						
	a	l raditiona	4				
20	h	Loggad					
	b	Leased					
	с	Free Hold					
	Remarks						
	Number of years you have resided in the	his area ?					
]			0-
21	a	0-5	0-10	0-20	0-30	0-40	5 0
	Remarks						
	Do you have an alternate land of your	own ? **]			
	Yes		No				
	If Yes where ?						
	Do you intend to resettle their ?						
	· · · · · · · · · · · · · · · · · · ·						
	If No what are your plans for resettlem	nent?			÷		
22		<u>.</u>					
	Resettlement Preference						
	a	In the same district					
	b	near the present home					
	c Not considered yet						
	d						
23	Do you feel the need for the constru	iction of E&	zЕ ?	Yes		No	

	If Yes, Why ?			
	If No, Why ?			
	How do you think the coming of E&E will effect your day to day activity ?			
24				
_				
	what according to you are the benefit			
	that you may acquire from this said project ?			
25				
	What are your fears from the said proj	ect ?		
26	26			
	What are your againstians from the pu	vince 9		
27	What are your aspirations from the pro	ject :		
	Project Impact (Observation)			
	a	Relocation		
28	b Loss of Jobs/ employment			
	c			
	d			
	e			

	Part C: IM	PACT ASSESSMENT (Directly Affected)		
	Are you aware about the c	construction of Entry and Exit point in your Village?		
1	a	Yes		
	b	No		
	Do you travel into Assam?			
2	а	Yes		
4	b	No		
	с	Never		
	How often do you go or cross towards the Assam border?			
-	a	Everyday		
3	b	Once in a week		
	c	Twice or more in a month		
	d	Never		
	What is the primary purpose of your visit to Assam?			
	a	Marketing		
	b	CasualLabourer		
	с	Medical accessibility		
4	d	Accessibility for education		
	d	Trading		
	e	Daily Wage		
	f	Others		

	a.	Unavailability of transport				
	b.	Payment made to people in authority				
	с.					
	d.					
	е.					
	What is the mode of transport used?	What is the mode of transport used?				
6	a.	Public transportation				
U	b.	Private transportation				
	с.	By foot				
	Which route do you use?					
7	а.	Village/interior roads				
/	b.	Main state highway				
	с.	Other				
	Do you face any problems while returning back from Assam?					
8	а	Yes				
0	b	No				
	c	Never				
	If yes, what are the problems faced by you?					
	а.	Unavailability of transport				
9	b.	Payment made to people in authority				
	с.					
	d.					
	е.					
10	Do people from Assam come to your vi	llage?				
10	а	Yes				

	b	No			
	с	Never			
	For what purposes have the Assam people come into the village?				
	a	Trading of Goods			
11	b	Driving			
11	с	CasualLabourer			
	d	Daily wagers			
	e	Others			
	Have you faced any kind of problem w	ith the Assam People?			
12	a	Yes			
12	b	No			
		Remarks			
	What are your concerns when people from outside come into the village?				
	а.	influx			
	b.	Social Mischief			
12	с.	Inter-marriage			
13	d.	Safety			
	e	Theft			
	f				
	g				
	Do you have to pay a fee for trading in	Market?			
14	a	Yes			
14	b	No			
	с	Never			
15	If yes, how much and how many times	do you pay?			

	a.	Once a mon	th			
	b.	Every market day				
	с.	Annually				
16	Who collects this trading fee from you ?					
17 18 19	b No c Never 18 How much do they pay for trading in					
20	Is the produce exported out ? Yes : No : Where:					
	In Flow of goods		From	Out flow of From Goods		From
	1)			1)		
	2)			2)		_
-01	3)			3)		
21	4)			4)		_
	5)			5)		
	6)			6)		

	What do you feel about the construction of an Entry and Exit point?				
22	a	Good			
	b	Bad			
	с	Okay			
23	How will the the market flow on setting up of E&E point ?				
	a	It will make it better			
	b	It will make it worse			
	с	No change			
	How will it affect the relations between the people on both sides of the EnE				
	a.	It will make it better			
	b	It will make it worse			
24	с	No change			
	d				
	e				
	What according to you are the reasons for such feeling?				
25	a				
	b				
	What according to you are the ways in which an entry and exit point should function?				
26	a	Check on illegal immigration			
26	b	Check on illegal flow of trades and goods			
	с	Check on criminal intent			
	d	Others			

Will the construction of a	n E&E Point affect community life of the people in the vill	age?		
а.	Yes			
b.	No			
c	No Change			
Will the construction of a	n E&E Point affect the safety of the people in the village?	J.		
win the construction of an E&E Point affect the safety of the people in the vinage:				
a	It will make it better			
b.	It will make it worse	It will make it worse		
с.	No change			
What according to you are the problems that may come up during the construction work?				
a	Non utilization of land			
b	Environment problem			
c	Resistance from people			
d	Incompletion of work			
e		,		
	Others			
	a. b. c Will the construction of an b. c. What according to you are work? a b c d	b. No c No Change Will the construction of an E&E Point affect the safety of the people in the village? a It will make it better b. It will make it better c. No change What according to you are the problew that may come up during the construction work? a Non utilization of land b Environment problem c Resistance from people d Incompletion of work		

	а	Traffic congestion			
	b Noise pollution				
	c	Difficulty in registration for arrival and departure			
	d	Over payment of fee Employment of outsider			
	е				
	f	Poor maintenance			
	g	Loss of good rapport on both side			
	h	Others			
31	What according to you are the ways to address the problems?				
	a.				
	b				
32	What are your aspiration from the said project?				
	а				
	b				

Thank you for your time